SANTOSH Deemed to be University



4.1.1. Teaching- learning and skills acquisition facilities in the Institution

Geotagged photographs of the facilities

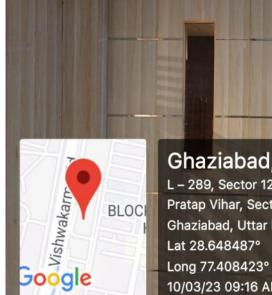
LECTURE HALL-1






LECTURE HALL-2

LECTURE THEATRE-2



SPS Map Camera

Ghaziabad, Uttar Pradesh, India L – 289, Sector 12, Near Santosh Medical College, Pratap Vihar, Sector 12, Block J, Pratap Vihar, Ghaziabad, Uttar Pradesh 201009, India Lat 28.648487° Long 77.408423° 10/03/23 09:16 AM GMT +05:30



LECTURE HALL-3



LECTURE HALL - 4





LECTURE HALL - 6




LECTURE HALL - 7



LECTURE HALL - 8



LECTURE HALL - 9



DEMONSTRATION HALL - BIOCHEMISTRY

(主

Google

GPS Map Camera

Ghaziabad, Uttar Pradesh, India Ms12 VK palace, near Santosh Medical college, Sector 12, Block J, Pratap Vihar, Ghaziabad, Uttar Pradesh 201009, India Lat 28.648984° Long 77.408562° 25/02/23 09:29 AM GMT +05:30


DEMONSTRATION HALL - RADIOLOGY



SEMINAR ROOM - MEDICINE



CENTRAL RESEARCH BOARD ROOM



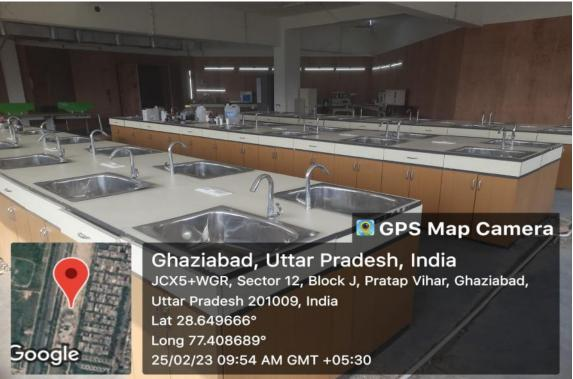
Ghaziabad, Uttar Pradesh, India No.1, Santosh Nagar, Sector 12, Block J, Pratap Vihar, Ghaziabad, Uttar Pradesh 201009, India Lat 28.648988° Long 77.408295° 25/02/23 09:36 AM GMT +05:30

🔋 GPS Map Camera


ANATOMY MUSEUM



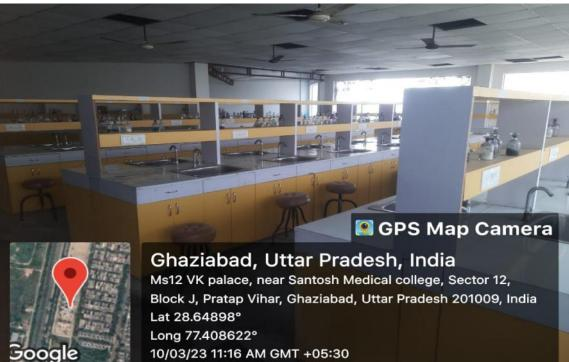
PHYSIOLOGY LAB



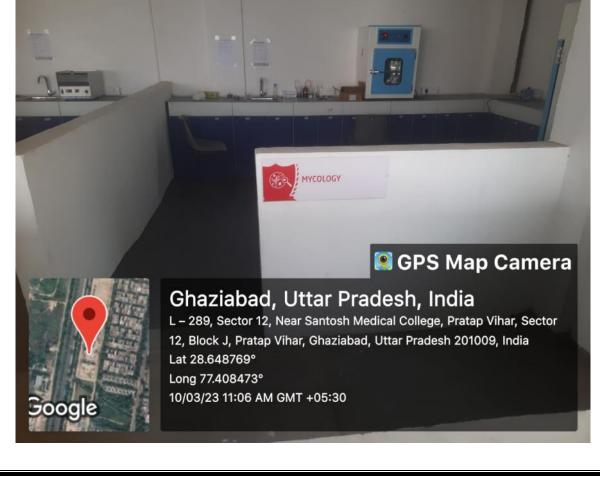
BIOCHEMISTRY LAB




PATHOLOGY LAB



MICROBIOLOGY LAB



PHARMACOLOGY CAL LAB




COMMUNITY MEDICINE MUSEUM





PHANTOM LAB - DENTAL



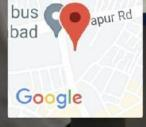


CENTRAL LAB



SKILL LAB - SURGERY





B-34, RDC, 3RD FLOOR Rajnagar Above Maharani Restaurant, Maliwara, Nehru Nagar, Ghaziabad, Uttar Pradesh 201001, India Lat 28.66957° Long 77.43233° 06/08/22 01:35 PM

SKILL LAB - PAEDIATRICS



SKILL LAB - PEDODONTICS



WET LAB - GENERAL SURGERY



